
Figs for doc detailing the experiment

by C. N. Rooke University of Salford (Aug 2010)

Fig 1 & 2 Key DMP

Main entrance



Laccess through The Plaza) Mayo Building 🏠 ← Blue Area Green Area (1st Floor) Orange Area (1st Floor) Purple Area (1st Floor) Ortho & Fracture Clinic (1st Floor) Intensive Care Unit (ICU) (3rd Floor) Surgical Admissions Lounge (Third Floor) **Ground Floor** The Plaza Shopping Mall 🏠 Breast Unit Offices Cardiorespiratory Investigations (ECG) Cardiology & Chest Clinic 🌍 Oral & Facial Surgery 🌍 Orthodontics 会 Pre-Operative Podiatry/Foot Health S Pharmacy (Out Patients in Plaza)

Fig 3 & 4 Corridor on first floor

Entry to route 1



Fig 5 & 6

Entry to route 2

Second DMP





Fig 7 & 8 Exit point for route 1

Lift area for route 2



Fig 9 & 10


Plaza Shopping Mall 1

Plaza Shopping Mall 2



Fig 11 & 12

Plaza Shopping Mall 3



Sign announcing the entry point for route 3




Fig 13 & 14

Directions for the lift area for route 4



Red area directory



Fig 15 & 16

Exit for rout 3



Final DMP for route 1, 2 & 3



Fig 17: Lift area for route 4



Fig 18: Area where all the routes converge



Fig 19: Door (left) exiting into connecting corridor




Fig 20 & 21

Beginning of the connecting corridor

Signs seen further down the corridor

